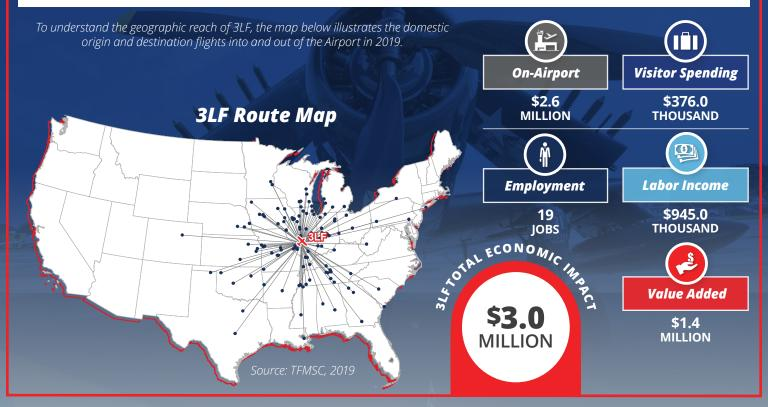


LITCHFIELD MUNICIPAL

ABOUT THE AIRPORT

Litchfield Municipal Airport (3LF) is a general aviation airport located in southwest-central Illinois in Montgomery County. The Airport is located approximately two miles southwest of Litchfield's central business district and approximately 44 miles south of Springfield. 3LF is publicly owned and operated by the Litchfield Airport Authority. 3LF is located near Interstate 55, Route 16, and US Route 66 which makes it accessible to surrounding communities. The Airport acts as a gateway for recreational fliers and experiences frequent usage from corporate and business fliers, aerial inspection and photography, police and law enforcement operations, and aircraft flight testing. 3LF provides flight training, aircraft rental, and aircraft repair and inspection through its on-site FBOs.



WHAT IS ECONOMIC IMPACT?



On-Airport Activity

The impacts generated by airports including airport management and administration, airport tenants, as well as on-airport construction.



Visitor Spending

The impacts generated by out-of-state visitors to Illinois, for personal or business reasons, who spend money on accommodations, food and beverage, local ground transportation, retail, and entertainment.



Employment

Number of people employed, including part-time and full-time.



Labor Income

Also known as "payroll"; total employment compensation, including wages and other benefits (e.g., healthcare insurance payments, retirement).



Economic contributions from industries in Illinois that receive or ship air cargo through Illinois airport.
Air Cargo impacts are quantified at the District and Statewide levels only.

Value Added



The economic productivity of each aviation-related business establishment, calculated as business revenue earned minus the cost of purchasing goods and services from other businesses. It includes all labor compensation, profits, and business taxes paid.

REGION 4 IDOT Districts 6 & 7

Region 4 is located in south central Illinois and spans the width of the state, bordering Missouri and Indiana, and is home to the state capital, Springfield. Abraham Lincoln Capital Airport (SPI), serves as a gateway to the Greater Springfield area which encompasses historic tourism destinations, a 150-acre Airport Commerce Park, and the IDOT Division of Aeronautics office. Decatur Airport (DEC) also serves as a gateway to central Illinois for visitors and is supported by nine on-site tenants employing 355 people. Airports in Region 4 generated 18,851 jobs, \$900.7 million in labor income, \$1.5 billion in value added, and \$3.4 billion in total economic impact.



On-Airport \$1.1 BILLION



Visitor Spending \$222.6 MILLION



Employment 18,851 JOBS




Air Cargo \$2.1 BILLION

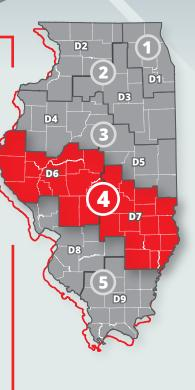


Labor Income \$900.7 MILLION



Value Added \$1.5 BILLION





STATEWIDE

Illinois boasts a robust aviation system of over 80 airports, including some of the busiest facilities on the globe. To support this robust system, the Illinois Department of Transportation (IDOT) initiated the development of the Illinois Aviation Economic Impact Analysis (EIA) to quantify each airport's annual monetary contribution to their local, regional, and statewide economies. The EIA determined that Illinois' airports generated 492,768 jobs and contributed \$95.5 billion to the state's economy in 2019.



On-Airport \$38.4 BILLION



Visitor Spending \$21.2 BILLION



Employment 492,768 JOBS



Air Cargo \$35.9 BILLION



Labor Income \$32.6 BILLION



Value Added \$53.8 BILLION



