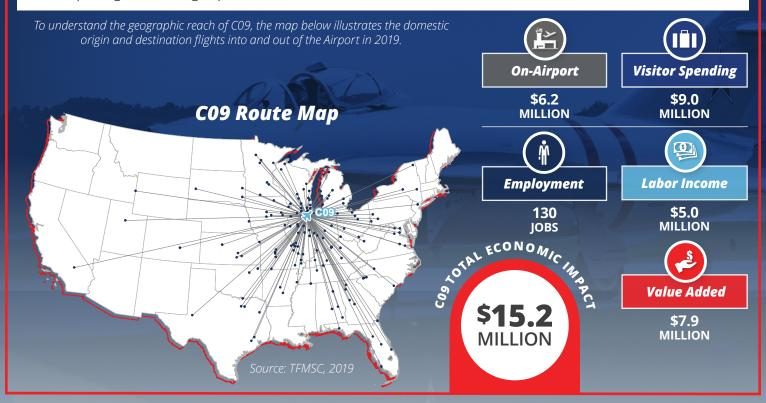
<u>C09</u>



MORRIS MUNICIPAL-JAMES R WASHBURN FIELD

ABOUT THE AIRPORT

Morris Municipal-James R Washburn Field (C09) is a general aviation airport in northeast Illinois located in Grundy County, approximately five miles north of the City of Morris. The Airport is publicly owned and operated by the City of Morris. In addition to frequent recreational flying, the Airport also supports a significant amount of corporate flying. The Airport's proximity to I-80 and Route 47 increases accessibility and improves business opportunities for warehousing and logistics within the community. Duke Industries and Costco are two large corporations that frequently use C09. Additional activities supported by the Airport include aerial agricultural application, aerial inspection, law enforcement operations, military exercises, environmental patrol, aerial photography, traffic and news reporting, and air cargo operations.



WHAT IS ECONOMIC IMPACT?



On-Airport Activity

The impacts generated by airports including airport management and administration, airport tenants, as well as on-airport construction.



Visitor Spending

The impacts generated by out-of-state visitors to Illinois, for personal or business reasons, who spend money on accommodations, food and beverage, local ground transportation, retail, and entertainment.




Employment

Number of people employed, including part-time and full-time.



Labor Income

Also known as "payroll"; total employment compensation, including wages and other benefits (e.g., healthcare insurance payments, retirement).



Economic contributions from industries in Illinois that receive or ship air cargo through Illinois airport.
Air Cargo impacts are quantified at the District and Statewide levels only.



Value Added

Air Cargo

The economic productivity of each aviation-related business establishment, calculated as business revenue earned minus the cost of purchasing goods and services from other businesses. It includes all labor compensation, profits, and business taxes paid.

REGION 2

■ IDOT Districts 2 & 3

Region 2 is located in northern Illinois and covers diverse regions that borders lowa, Wisconsin, and Indiana. Visitors travel to the area through the Region's two commercial service airports and 13 general aviation airports. Chicago Rockford International Airport (RFD) is the largest airport in this region and is responsible for employing 21,400 people, making it a significant economic driver. RFD also serves as the second largest UPS hub in North America and Quad City International Airport (MLI), the other commercial service airport in the region, supports significant business and air cargo activity which significantly contributes to the local and state economies. Region 2's airports generated 37,685 jobs, \$2.3 billion in labor income, \$4.0 billion in value added, and \$8.1 billion in total economic impact.



On-Airport \$4.8 BILLION



Visitor Spending \$383.7 MILLION



Employment 37,685 IOBS



Air Cargo \$3.0 BILLION

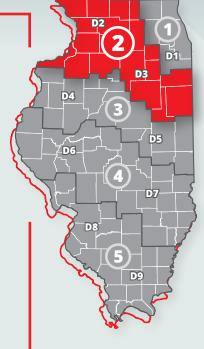


Labor Income \$2.3 BILLION



Value Added \$4.0 BILLION





STATEWIDE

Illinois boasts a robust aviation system of over 80 airports, including some of the busiest facilities on the globe. To support this robust system, the Illinois Department of Transportation (IDOT) initiated the development of the Illinois Aviation Economic Impact Analysis (EIA) to quantify each airport's annual monetary contribution to their local, regional, and statewide economies. The EIA determined that Illinois' airports generated 492,768 jobs and contributed \$95.5 billion to the state's economy in 2019.



On-Airport \$38.4 BILLION



Visitor Spending \$21.2 BILLION



Employment 492,768 JOBS



Air Cargo \$35.9 BILLION



Labor Income \$32.6 BILLION



Value Added \$53.8 BILLION



